# Quaker Meetings: Maps and Charts Canada, NY and PA

Maps of the locations of meetings are a great visual aid in following the path through the Quaker hierarchy of meetings.

## Arthur G. Dorland maps and charts

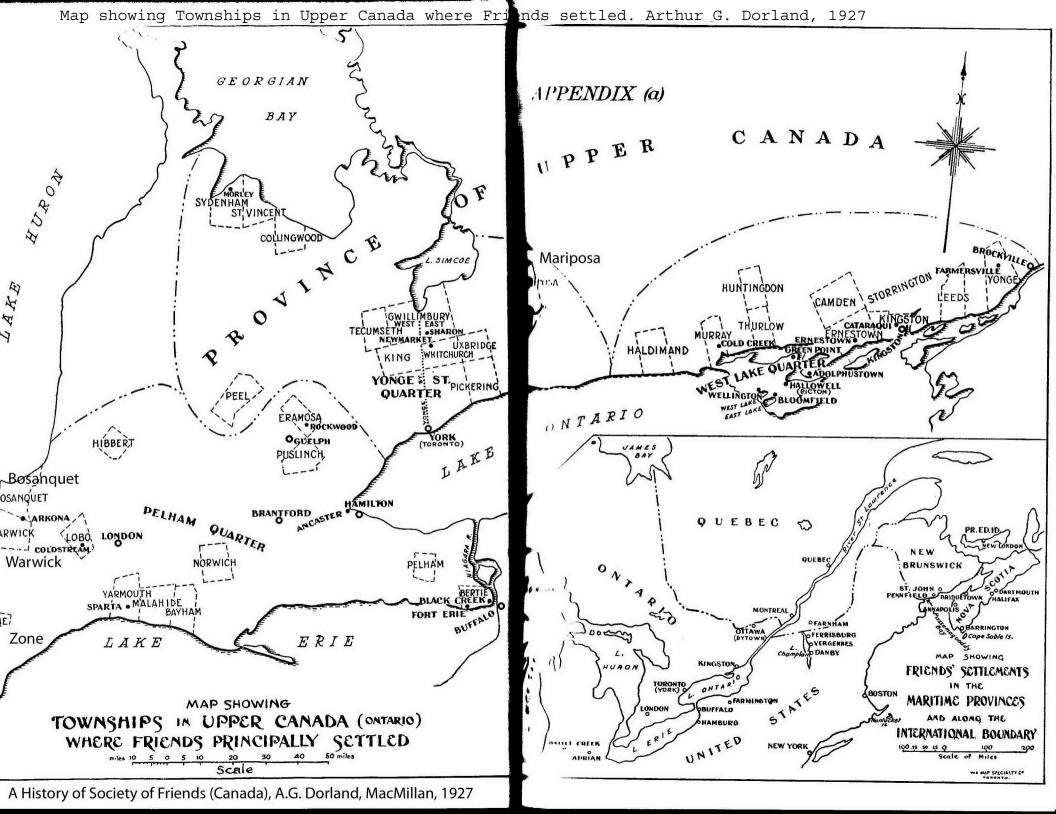
The map and two charts attached below are marked as Appendices a, b and c and are from A History of the Society of Friends (Quakers) in Canada, Arthur Garratt Dorland, 1927, Macmillan. These appendices are from the front and back endpapers. They are:

- 1. Appendix a: Map showing Townships in Upper Canada where Friends settled.
- 2. Appendix b: Meetings established by Society of Friends in Canada prior to the "Great Separation" of 1828.
- Appendix c: Chart of Meetings belonging to "Orthodox" and Hicksite" Friends in Canada after 1828.

## Maps on the internet

There are a number of maps of the locations of Quaker meetings available on the internet. A few examples are these.

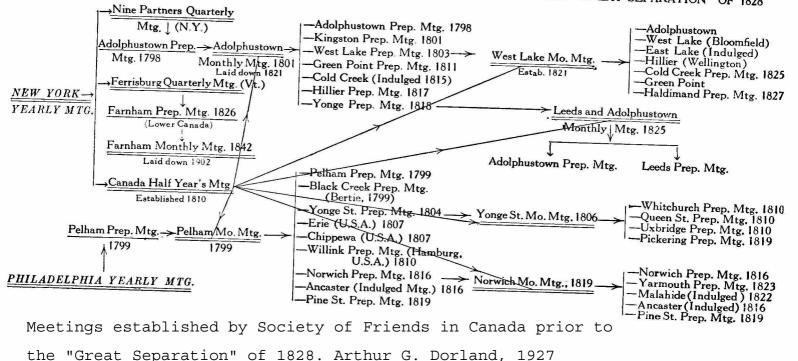
- Map of the Meetings Constituting the New York Yearly Meeting of Friends, L. Ricketson, 1821, Available at Tracing Your Roots in Greene County, NY. <a href="https://sites.rootsweb.com/~nygreen2/map">https://sites.rootsweb.com/~nygreen2/map</a> of quaker meeting houses.htm
- Map of the Constituent Meetings of the New York Yearly Meeting as of 1828 by John E. Brush, Published in <u>Quaker Crosscurrents</u>, page 38. The book is online at Google Books. Scroll to page 38.
- 3. Map of the Philadelphia Yearly Meeting, 1838 https://blogs.ancestry.com/ancestry/files/2014/10/Quaker\_Philadelphia-YM.jpeg



## APPENDIX (b)

### CHART I

MEETINGS ESTABLISHED BY THE SOCIETY OF FRIENDS IN CANADA PRIOR TO THE "GREAT SEPARATION" OF 1828



## APPENDIX (c)

#### CHART II

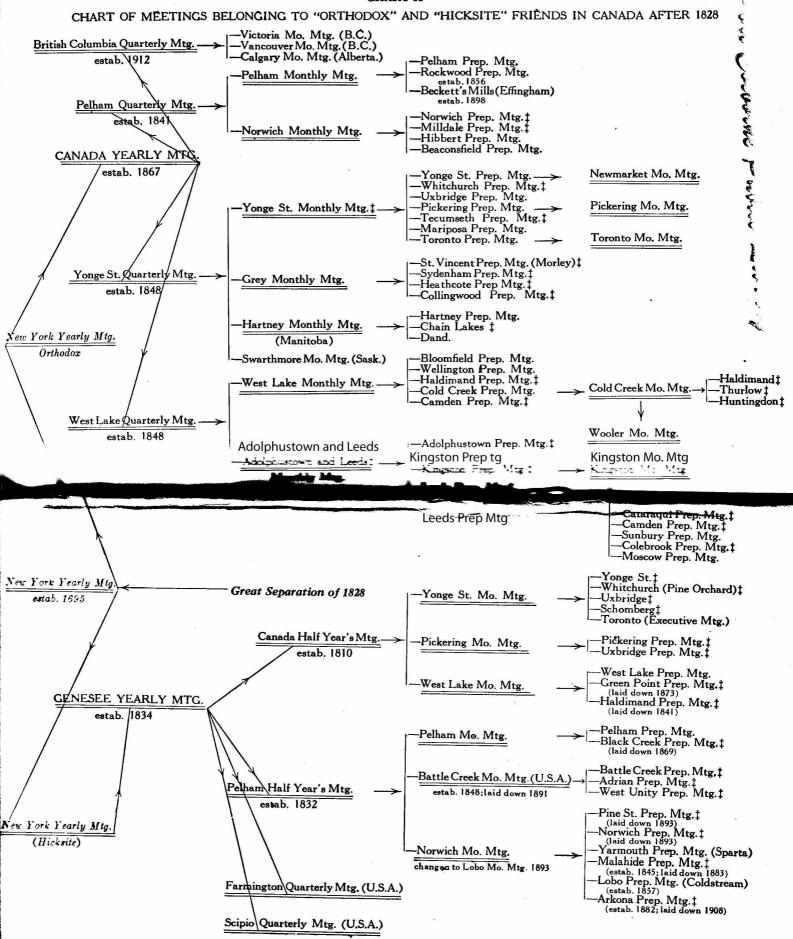


Chart of Meetings belonging to "Orthodox" and Hicksite" Friends in Canada after 1828. Arthur G. Dorland, 1927 

† Denotes a defunct meeting.

From: A History of Society of Friends (Canada), A.G. Dorland, MacMillan, 1927